

		partment of Environn a Department of Nat		-				Indiana Dag Natural Page
FY22 FPMS Interspency Nonstructural Flood Black Manageme Leveraged Researces (with emphasis on collaborative correction), Proce used prevention, include their sevent by others can be obtained and the obtained administrative control of the greatest deviation of an administration that is deviated	Przz FPMS Interagency No	nstructural Flood Risk Managem Patter New Sept Consisten	ent Proposal Template		ency NeroStructural Hoce		-	
ex have reviewed and be supportive of the proposal. Note that notion citatria emphasize collab lanear finance existance; USACE		ter ter	In Adding Contribution 12 - Immed	C) will be pro	Nace specify requested information, where via FIE/TaNE. Beathdown of ISACE Costs (Labor, 1) contracting or subtrantial data tohot	-	and concern	NAME AND ADDRESS OF TAXABLE
Agency Name Polici of Contast Name Name Decalption	Indiana Department of National Resources Devices of Willow	CI internation, softwark, and participation in workshops	Constitution Type Completion Oute		Nilgenity of UNIX2 hands are he takes			
Laurante Original de la construcción de pageste de la construcción de	Againey Hume Point of Castao Tata San San San San San San San San San Sa	in can	New Conciliation (2)	ating Aviliation	ar ya da awala dan shara ta'ar 1996 si 1998 Marina da da da da da araw yana ya sa	tarrent energies all de anterette par	iyana i danar Manafestar, M	inni), te neure of anyone i day administ
Addressers Renewlast Reserve S20,000,00 Pattern	Indiara Deportment d' Emisormantal Management	-04	Carabisdar Tgel Carpelar Cale		na bing social, and an and of the sh spart presses of approximation that before Pressenge of an large)			
Agency Nume index of Contact Name Scope Checklopion	Add Incours Informe Latitude I. If Applicable: Commissions of the	All Investored SIRUBALING		No chail be a ort files must	chreatic Attach documentation in email, initian, in the Parlner Dap to from the plate team lead. Row in cert words. District PDC Reme	port Template. II	(the property	
Development of program, providing inclusion information, naturally, and participation in watchings.	a) improves environmental function, or	Verlands improve water quality provide holds? Climate charge by claring carbon. Highlighting the protection of these valuable resources.	for numerous species, and sondoil or inportance of wetlands should lead to		nat rogier		-	Net that is
Construction Services					Can tagin			Denira fasor
Partner Agenry Name Poliet of Careact Name Scope Geneladion	 b) Seculation search resolutions and detection (mechanized life, cable), evaluation, or caking assistance). 	Removaus, anialos have highlighted that the lense read property values and orthonics the quality of 10 to Tes.	ly of national summoundinguisati increase In, and sumliancial model for non-subsystem	3 Mc	Eside Esinet		1994 B.04	t Danie Rosel
perce				AT#3 14000	t Ture at host one partner preset, er submission. Reviewers will consider	Sec. or optional Pr	atter baser	it temption, which is from 2000 if a entrem viscos in their own words.
		Tour Loff.			Page 5 of			





























•		









_

29











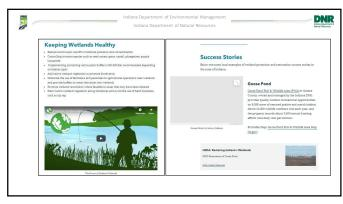


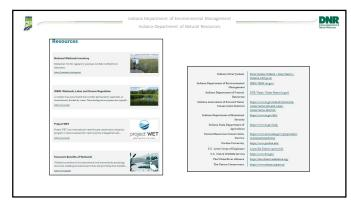


















Indiana Wetlands Educational Outreach

Resources

The following links & resources are provided from the August 16th, 2022 meeting.

National Wetlands Inventory (NWI)*:

<u>https://fwsprimary.wim.usgs.gov/wetlands/apps/wetlands-mapper/</u> *Disclaimer: not for regulatory purposes; not field verified & not delineated!

USDA Web Soil Survey (WSS): <u>https://websoilsurvey.sc.egov.usda.gov/App/HomePage.htm</u>

IDEM – Indiana Wetlands: <u>https://www.in.gov/idem/wetlands/</u>

Indiana Waterways Inquiry Request: https://www.in.gov/waterways/

An IDEM/DNR joint website including a permitting tool

EPA – Wetlands: https://www.epa.gov/wetlands

USACE - Wetlands: https://www.usace.army.mil/

https://www.lrl.usace.army.mil/Missions/Regulatory/Water/Wetland-Info/

DNR Indiana Wetlands Conservation Plan https://www.in.gov/dnr/fish-and-wildlife/about-us/indiana-wetlands-conservation-plan/

Wetland Reserve Easements (WRE): https://www.nrcs.usda.gov/wps/portal/nrcs/detail/null/?cid=nrcseprd416653

Indiana Conservation Reserve Enhancement Program (CREP): https://www.in.gov/isda/divisions/soil-conservation/conservation-reserve-enhancement-program/

Watershed Funding Matrix: https://www.in.gov/idem/nps/funding/non-idem-funding/funding-matrix/

Education & Getting Involved!

February 2nd is World Wetlands Day! <u>https://www.worldwetlandsday.org/</u>

May is American Wetlands Month!

Environmental Protection Agency (EPA): https://www.epa.gov/wetlands/may-american-wetlands-month

U.S. Fish & Wildlife Service (USFWS): https://www.fws.gov/wetlands-month

Wetland Education

Project WET: https://www.projectwet.org/

Indiana Silver Jackets Wetland Education Outreach: GIS Story Map



Link to GIS Story Map:

https://storymaps.arcgis.com/stories/aaaa3df2f00e421a92421a063552463f